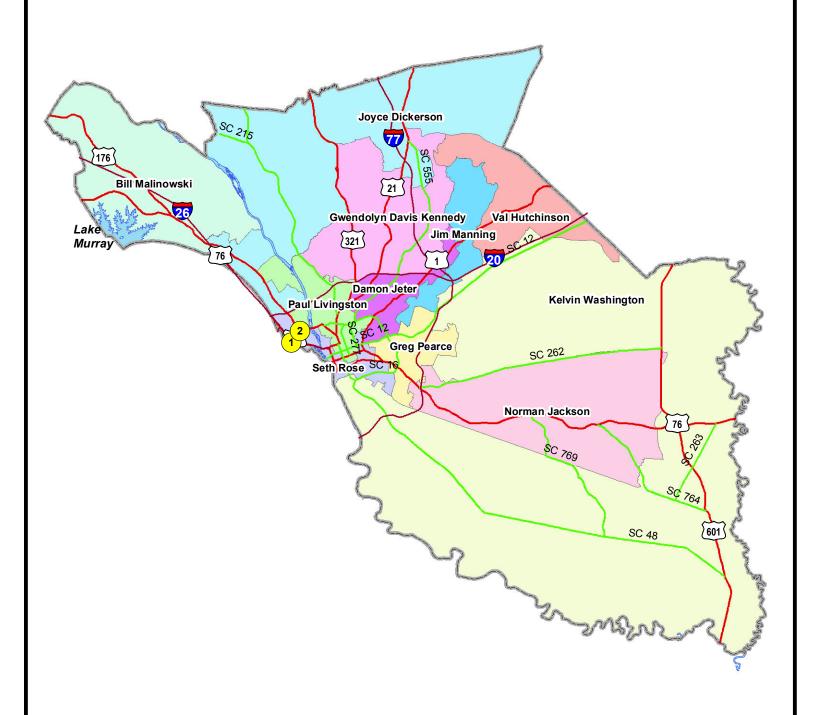
RICHLAND COUNTY PLANNING COMMISSION



DECEMBER 3, 2012

RICHLAND COUNTY PLANNING COMMISSION DECEMBER 3, 2012



CASE NO.	APPLICANT	TMS NO.	LOCATION	DISTRICT
1. 12-36 MA	Brian South	07306-04-16/19/20 & 07305-05-03/04	Brevard St. & Jefferson Allen Dr.	Rose
2. 12-37 MA	Brian South	07306-04-05	Saluda River Rd.	Rose

RICHLAND COUNTY PLANNING COMMISSION

Monday, December 3, 2012
Agenda
1:00 PM
2020 Hampton Street
2nd Floor, Council Chambers

STAFF Tracy Hegler, AICP......Planning Director Geonard Price.....Deputy Planning Director/Zoning Administrator Amelia R. Linder, Esq.Attorney Holland Jay Leger, AICP......Planning Services Manager

PUBLIC NOTICE ANNOUNCEMENT

PRESENTATION OF MINUTES FOR APPROVAL

November 2012 Minutes

MOTIONS

ADOPTION OF THE AGENDA

ROAD NAMES

MAP AMENDMENTS [ACTION]

- Case # 12-36 MA
 Brian South
 RS-LD to RS-MD (2.38 acres)
 Brevard St. & Jefferson Allen Dr.
 TMS# 07306-04-16/19/20 & 07305-05-03/04
 Page 1
- Case # 12-37 MA
 Brian South
 RS-LD/RS-MD to OI (.831 acres)
 Saluda River Rd.
 TMS# 07306-04-05 & 01(p)
 Page 9

TEXT AMENDMENTS [ACTION]

1. AN ORDINANCE AMENDING THE RICHLAND COUNTY CODE OF ORDINANCES, CHAPTER 26, LAND DEVELOPMENT; ARTICLE X, SUBDIVISION REGULATIONS; SECTION 26-224, CERTAIN SUBDIVISIONS EXEMPT FROM ROAD STANDARDS; SO AS TO DELETE THE REQUIREMENT OF COUNTY REVIEW FEES. Page 19

ITEMS FOR DISCUSSION

- 1. JLUS Update
- 2. Land Disturbance Permit
- 3. Planning Commission Rules & Procedures

DIRECTOR'S REPORT OF ACTION

- 1. Zoning Public Hearing Report
- 2. Development Review Team Report

COUNTY COUNCIL REPORT OF ACTION

ADJOURNMENT



Richland County Planning & Development Services Department

Map Amendment Staff Report

PC MEETING DATE: December 3, 2012

RC PROJECT: 12-36MA APPLICANT: Brian South

LOCATION: Brevard Street & Jefferson Allen Drive

TAX MAP NUMBER: 07306-04-16, 19, 20 & 07305-05-03, & 04

ACREAGE: 2.38 acres
EXISTING ZONING: RS-LD
PROPOSED ZONING: RS-MD

PC SIGN POSTING: November 16, 2012

Staff Recommendation

Approval

Background /Zoning History

The current zoning, Residential Single Family Low Density District (RD-LD) reflects the original zoning as adopted September 7, 1977.

The parcels contain three hundred and fifty nine (359) feet of frontage along Jefferson Allen Drive and two hundred and sixty three (263) feet of frontage along Brevard Street.

There are four tax map parcels (07306-04-05, 21, 24 & 07306-05-15) northeast of the subject properties that were rezoned to Residential Single-Family Medium Density District (RS-MD) under Ordinance Number 063-10HR (case number 10-23MA). Additionally, two parcels located northwest were rezoned to Residential Single-Family Medium Density District (RS-MD) under Ordinance Number 079-10HR (case number 10-30MA).

Summary

The Residential Single Family Medium Density District (RS-MD) is intended as a single family, detached residential district of medium densities, and the requirements for this district are designed to maintain a suitable environment for single family living.

Minimum lot area is 8,500 square feet, or as determined by DHEC. The maximum density standard: no more than one principal dwelling unit may be placed on a lot except for permitted accessory dwellings.

- The gross density for this site is approximately: 12 dwelling units
- The net density for this site is approximately: 8 dwelling units

Direction	Existing Zoning	Use
North:	RS-MD	Undeveloped
South:	RS-LD	Single-family
East:	RS-MD	Undeveloped
West:	RS-LD	Single-family and Manufactured Homes

Plans & Policies

The <u>2009 Richland County Comprehensive Plan "Future Land Use Map"</u> designates this area as a **Priority Investment Area** in the **Beltway Planning Area**.

Priority Investment Area

<u>Objective</u>: "Residential housing should be varied at moderate to high densities (4-16 dwelling units per acre). Residential developments are encouraged to contain a deliberate mix of residential, commercial, and civic uses and should include affordable housing. Single family developments may be encroached by Multifamily or Planned Development Districts (PDD) to act as a buffer from higher intensity uses. Multifamily developments are appropriate when completing a block face or in conjunction with a PDD."

<u>Compliance</u>: The proposed rezoning is in compliance with the Comprehensive Plan recommendation for residential densities as well as the surrounding residential zoning.

Broad River Corridor & Community Study

Future Land Use and Development Concept Plan

The parcels are located in the Greystone Boulevard Commercial District. The Greystone Boulevard Commercial District recommends:

- Consolidation of large scale big-box stores and auto-dealerships into an interconnected mix of residential, neighborhood-oriented commercial, civic and regional commercial establishments.
- Revise Future Land Use and Zoning to remove obstacles that discourage mixed-use development and big-box development.
- Establish maximum and minimum parking requirements for all commercial uses.
- Prohibit surface parking between sidewalks and retail storefronts.
- Minimize driveway access points along roadways.

The subject parcels are further identified as a transition Mixed-Use District. Under the Land Use and Development section it recommends that

"Neighborhood Residential districts generally occupy areas adjacent to the Transition Mixed-Use District and change character based on proximity to established single-family residential neighborhoods. As implementation of the Master Plan proceeds, some increase in residential density is anticipated within Neighborhood Residential Districts that are located adjacent to Redevelopment Nodes."

Traffic Impact

The 2011 SCDOT traffic count (Station # 183), west of the subject parcel on Broad River Road identifies 25,900 Average Daily Trips (ADT's). Broad River Road is classified as a five lane undivided Principal Arterial, maintained by SCDOT with a design capacity of 33,600 ADT's. Broad River Road is currently operating at a Level of Service (LOS) "C".

The 2011 SCDOT traffic count (Station # 299), east of the subject parcel on Greystone Boulevard identifies 15,600 Average Daily Trips (ADT's). Greystone Boulevard is classified as a four lane undivided Minor Arterial, maintained by SCDOT with a design capacity of 24,800 ADT's. Greystone Boulevard is currently operating at a Level of Service (LOS) "B".

There are no planned or programmed improvements for Greystone Boulevard or this section of Broad River Road. The River Drive Bridge is undergoing construction to bring it up to current safety standards.

Conclusion

The existing parcels are undeveloped, contain a total of 2.38 acres and are heavily wooded. Both Brevard Street and Jefferson Allen Drive are narrow, unimproved, ditch-to-ditch constructed, gravel roads without sidewalks or streetlights. As previously stated, the parcels north and northeast were rezoned from RS-LD to RS-MD. Contiguous to the south are a number of RS-LD zoned properties with some of the parcels containing single family residences. The sites represent an opportunity for infill development in an area with existing services and infrastructure. The proposed zoning would be compatible with the surrounding districts and would also be in compliance with the recommendations of the Broad River Road Corridor Neighborhood Master Plan.

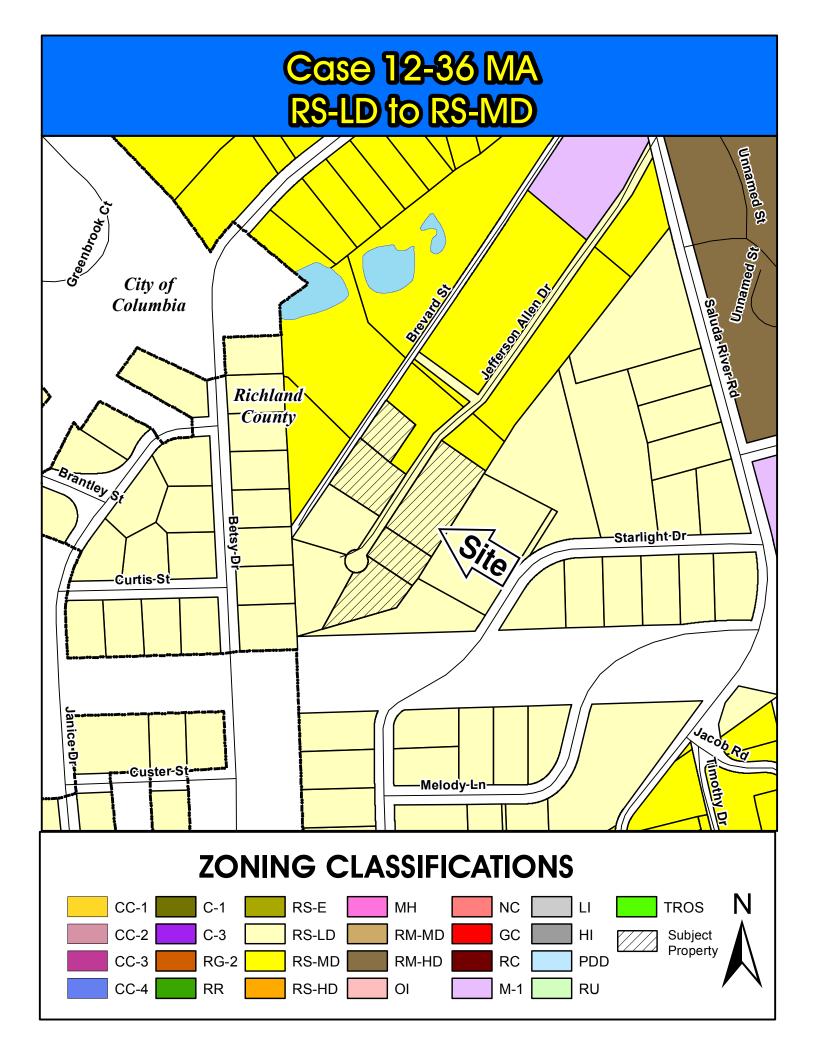
The subject parcels are part of the Richland One School District and are within fourteen hundred (1400) feet of H.B. Rhame Jr. Elementary and Saint Andrews Middle School; the elementary and middle schools are located on the same parcel.

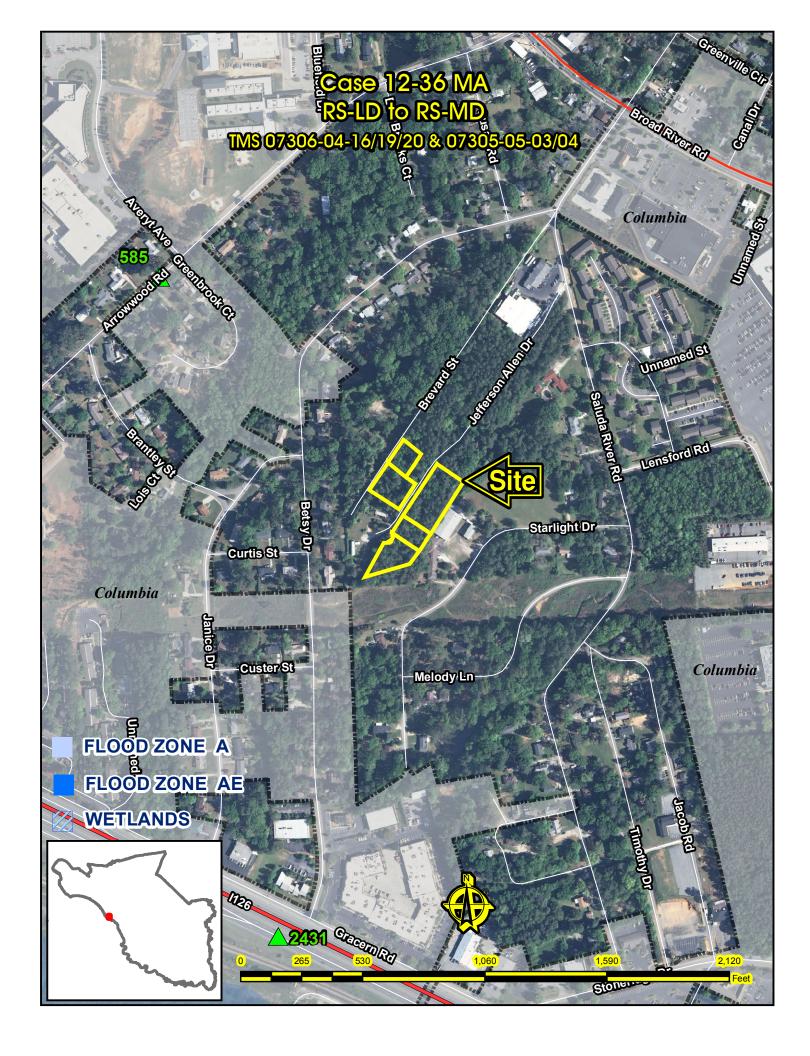
The Saint Andrews fire station (station number 6) is located on Briargate Circle roughly 1.4 miles northwest of the subject parcels. There is a fire hydrant located northeast of the subject parcel on Betsy Drive near the intersection of Brevard Street and Saluda River Road. The proposed rezoning would not negatively impact public services or traffic. Water and sewer would be provided by the City of Columbia.

Planning Staff recommends **Approval** of this map amendment.

Zoning Public Hearing Date

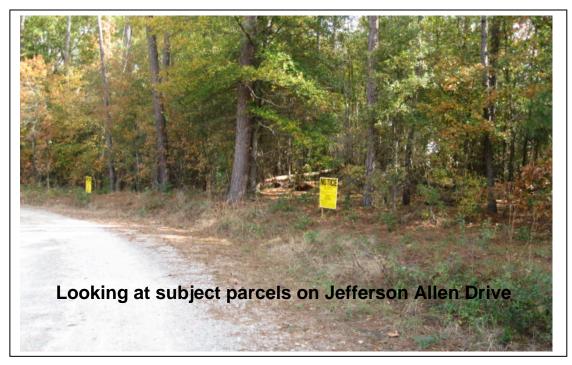
December 18, 2012






CASE 12-36 MA From RS-LD to RS-MD

TMS# 07306-04-16,19,20 & 07305-05-03-04 Brevard Street & Jefferson Allen Drive





The zoning change from RS-LD (Residential Low Density) to RS-MD (Residential Medium Density) would permit the introduction of the following uses which were not allowed previously in the original zoning

-22	MD	n SE
	USE TYPES	Single-Family, Zero Lot Line, Common



Richland County Planning & Development Services Department

Map Amendment Staff Report

PC MEETING DATE: December 3, 2012

RC PROJECT: 12-37MA APPLICANT: Brian South

LOCATION: Saluda River Road

TAX MAP NUMBER: 07306-04-05, & 01(Portion of)

ACREAGE: .831 acres

EXISTING ZONING: RS-MD & RS-LD

PROPOSED ZONING: O

PC SIGN POSTING: November 16, 2012

Staff Recommendation

Disapproval

Background /Zoning History

The Residential Single Family Low Density District (RS-LD) reflects the original zoning as adopted September 7, 1977. Parcel 07306-04-01 (P) is part of a County maintained unpaved road (Jefferson Allen Drive) and remains in the ownership of the applicant.

The Residential Single Family Medium Density District (RS-MD) parcel (07306-04-05) was part of a four parcel rezoning from RS-LD to RS-MD under Ordinance Number 063-10HR (case number 10-23MA). Additionally two parcels located further to the southwest along Brevard Street were rezoned to RS-MD under Ordinance Number 079-10HR (case number 10-30MA).

The parcels contain one hundred and sixty seven (167) feet of frontage along Jefferson Allen Drive and two hundred and twenty eight (228) feet of frontage along Saluda River Road.

Summary

The Office and Institutional District (OI) is intended to accommodate office, institutional, and certain types of residential uses in an area whose characteristics are neither general commercial nor exclusively residential in nature. Certain related structures and uses required to serve the needs of the area are permitted outright or are permitted as special exceptions subject to restrictions and requirements.

No minimum lot area, except as determined by DHEC. The maximum allowed density for residential uses is sixteen (16) dwelling units per acre.

- The gross density for this site is approximately: 13 dwelling units
- The net density for this site is approximately: 9 dwelling units

Direction	Existing Zoning	Use
North:	M-1	Warehouse
South:	RS-LD	Residential
East:	RM-HD	Multi-family
West:	RS-MD	Undeveloped

Plans & Policies

The <u>2009 Richland County Comprehensive Plan "Future Land Use Map"</u> designates this area as a **Priority Investment Area** in the **Beltway Planning Area**.

Priority Investment Area

<u>Objective</u>: "Commercial/Office activities should be located along arterial roads, traffic junctions, or areas where existing commercial and office uses are located."

Non-Compliance: Although the parcel is located south of an existing non-residential use, the parcel is not located along an arterial road or at a significant traffic junction. The proposed rezoning would encroach upon the existing residential development/zoning and uses in the area

Broad River Corridor & Community Study

Future Land Use and Development Concept Plan

The parcels are located in the Greystone Boulevard Commercial District. The Greystone Boulevard Commercial District recommends:

- Consolidation of large scale big-box stores and auto-dealerships into an interconnected mix of residential, neighborhood-oriented commercial, civic and regional commercial establishments.
- Revise Future Land Use and Zoning to remove obstacles that discourage mixed-use development and big-box development.
- Establish maximum and minimum parking requirements for all commercial uses.
- Prohibit surface parking between sidewalks and retail storefronts.
- Minimize driveway access points along roadways.

The subject parcels are further identified as a transition Mixed-Use District. Under the Land Use and Development section it recommends that

"Neighborhood Residential districts generally occupy areas adjacent to the Transition Mixed-Use District and change character based on proximity to established single-family residential neighborhoods. As implementation of the Master Plan proceeds, some increase in residential density is anticipated within Neighborhood Residential Districts that are located adjacent to Redevelopment Nodes."

Traffic Impact

The 2011 SCDOT traffic count (Station # 183), west of the subject parcel on Broad River Road identifies 25,900 Average Daily Trips (ADT's). Broad River Road is classified as a five lane undivided Principal Arterial, maintained by SCDOT with a design capacity of 33,600 ADT's. Broad River Road is currently operating at a Level of Service (LOS) "C".

The 2011 SCDOT traffic count (Station # 299), east of the subject parcel on Greystone Boulevard identifies 15,600 Average Daily Trips (ADT's). Greystone Boulevard is classified as a four lane undivided Minor Arterial, maintained by SCDOT with a design capacity of 24,800 ADT's. Greystone Boulevard is currently operating at a Level of Service (LOS) "B".

There are no planned or programmed improvements for Greystone Boulevard or this section of Broad River Road. The River Drive Bridge is undergoing construction to bring it up to current safety standards.

Conclusion

The subject property is wooded and undeveloped. Jefferson Allen Drive is a narrow, unimproved, ditch-to-ditch constructed, gravel residential service street without sidewalks or streetlights. A portion of Jefferson Allen Drive is part of the proposed rezoning. Saluda River Road serves as a paved minor collector and does not have sidewalks or streetlights. Saluda River Road serves as a cut-through street for traffic traveling from Broad River Road to Stoneridge Drive. Southwest of the subject parcels are a number of undeveloped parcels that were rezoned to RS-MD under case 10-23MA and case 10-30MA. South of the subject parcels is a RS-LD zoned parcel which contains an existing residence. East of the subject parcels is a Residential Multi Family High Density District (RM-HD) parcel containing an apartment complex (Copperfield Apartments). This subject parcels are located in an area with existing services and infrastructure.

The Office and Institutional District (OI) permits certain uses outright, such as residential, recreational, institutional, educational, civic, business and professional services, and retail trade and food services.

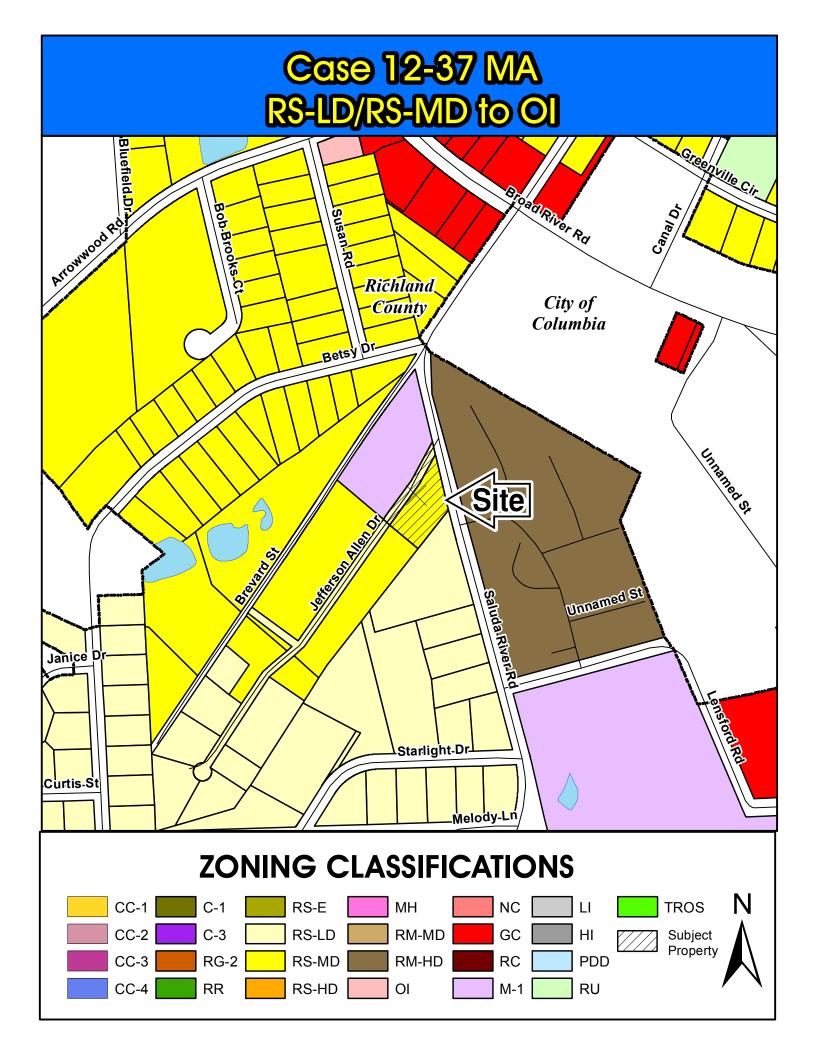
The subject parcels are part of the Richland One School District and are within eighteen hundred (1,600) feet of H.B. Rhame Jr. Elementary and Saint Andrews Middle School; the elementary and middle schools are located on the same parcel. The Saint Andrews fire station (station number 6) is located on Briargate Circle roughly 1.4 miles northwest of the subject parcels. There is a fire hydrant located northwest of the subject parcel on Betsy Drive near the intersection of Brevard Street and Saluda River Road. The proposed rezoning would not negatively impact public services or traffic. Water and sewer would be provided by the City of Columbia.

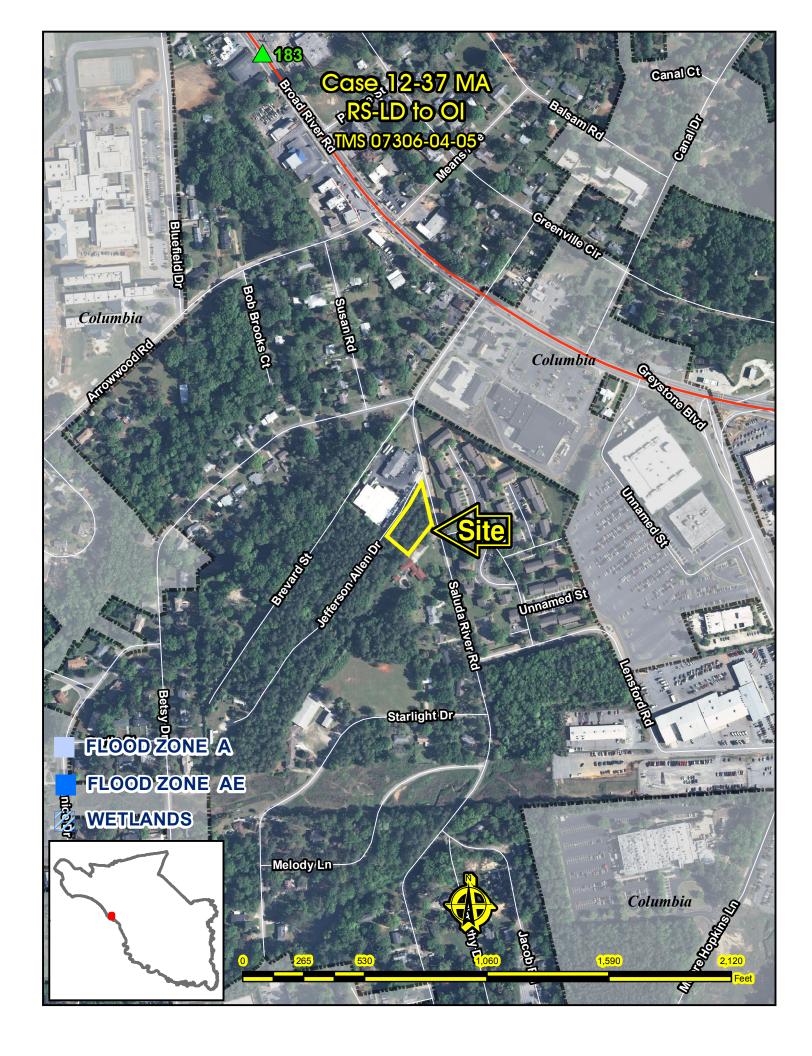
The property located to the north has been occupied by a non-residential warehousing business since the late 1960's, and is out of character. In addition, neither Saluda River Road nor Jefferson Allen Drive is designed to handle the type of traffic generated by the permitted uses in the proposed OI zoning. Although the subject parcel is located in a PIA, the subject parcels are not in compliance with the Comprehensive Plan's recommended objective for PIA's. The subject parcels are located near an existing business; however they are not located at a traffic junction or along an arterial road. Based upon the Broad River Corridor Plan's Future Land Use Plan recommendations for transitional medium-to-high density residential uses, the subject property would not be compatible.

For these reasons Planning Staff recommends **Disapproval** of this map amendment.

Zoning Public Hearing Date

December 18, 2012





CASE 12-37 MA From RS-LD/RS-MD to OI

TMS# 07306-04-05, 01(P) Jefferson Allen Drive & Saluda River Rd





The zoning change from RS-LD (Residential Low Density) to OI (Office/Institutional) would permit the introduction of the following uses which were not allowed previously in the original zoning

Continued Care Retirement Communities Continued Care Retirement Communities Bormitories Multi-Family, Not Otherwise Listed Single-Family, Zero Lot Line, Common Fraternity and Sorority Houses Fraternity and Sorority Houses Fraternity and Sorority Houses Fraternity and Sorority Houses Browling Congregate Facilities Bowling Congregate Facilities Bowling Conters Clubs or Lodges (Ord No.054-08HR; 9-16-08) Physical Fitness Centers Ambulance Services, Transport Ambulance Services, Transport Anditoriums, Coliseums, Stadiums Community Food Services Community Food Services Community Food Services Community Food Services Courts Day Care, Child, Licensed Center (Ord. 008-09HR; 2-17-09) Respectable Body Care, Child, Licensed Center (Ord. 008-09HR; 2-17-09) Physpitals Physical isted Physical isted Body Care, Child, Licensed Center (Ord. 008-09HR; 2-17-09) Physpitals Physpical isted			I
on : 9-16-08) : 9-16-08) -10HR) -10HR) -10HR) -10HR)	USE TYPES	0	5
on ; 9-16-08) 9-10HR) 09HR; 2-17-09)	Continued Care Retirement Communities	S	SR
on ; 9-16-08) 9-10HR) 09HR; 2-17-09) Ird. 008-09HR; 2-17-09)	Dormitories	S	SE
9-16-08) 9-16-08) 9-10HR) nrd. 008-09HR; 2-17-09)	Multi-Family, Not Otherwise Listed		Ь
; 9-16-08) 9-10HR) 09HR; 2-17-09)	Single-Family, Zero Lot Line, Common	S	SR
; 9-16-08) 9-10HR) 39HR; 2-17-09)	Fraternity and Sorority Houses		Ь
; 9-16-08) 9-10HR) 09HR; 2-17-09)	Group Homes (10 or More)	S	SE
; 9-16-08) 9-10HR) 39HR; 2-17-09) Ird. 008-09HR; 2-17-09)	Rooming and Boarding Houses	S	SE
; 9-16-08) 9-10HR) 09HR; 2-17-09) Ird. 008-09HR; 2-17-09)	Special Congregate Facilities	S	SE
; 9-16-08) 9-10HR) 09HR; 2-17-09) rd. 008-09HR; 2-17-09)	Bowling Centers		
9-10HR) 39HR; 2-17-09) 1rd. 008-09HR; 2-17-09)	Clubs or Lodges (Ord No.054-08HR; 9-16-08)	_	Ь
9-10HR) 09HR; 2-17-09) rd. 008-09HR; 2-17-09)	Dance Studios and Schools	_	Ь
9-10HR) 39HR; 2-17-09) 1rd. 008-09HR; 2-17-09)	Martial Arts Instructional Schools		Ь
9-10HR) 09HR; 2-17-09) rd. 008-09HR; 2-17-09)	Physical Fitness Centers		Ь
0-10HR)	Ambulance Services, Transport	_	Ь
7-10HR) D9HR; 2-17-09) Ird. 008-09HR; 2-17-09)	Auditoriums, Coliseums, Stadiums		Ь
09HR; 2-17-09) rd. 008-09HR; 2-17-09)	Cemeteries, Mausoleums (Ord. 069-10HR)	S	SR
09HR; 2-17-09) Ird. 008-09HR; 2-17-09)	Colleges and Universities		Ь
09HR; 2-17-09) rd. 008-09HR; 2-17-09)	Community Food Services	_	Ь
лед. 008-09HR; 2-17-09)	Courts	_	Ь
rd. 008-09HR; 2-17-09)	Day Care Centers, Adult (Ord. 008-09HR; 2-17-09)	S	SR
		S	SR
	Government Offices	_	Ъ
	Hospitals	_	Ь
	Individual and Family Services, Not	_	Ъ
Office Wise Listed	Olinerwise Listeu		\Box

Museums and Galleries	Δ_
Nursing and Convalescent Homes	۵
Orphanages	Ь
Post Offices	Ь
Schools, Administrative Facilities	Ь
Schools, Business, Computer and Management Training	Ь
Schools, Fine Arts Instruction	Ь
Schools, Junior Colleges	Ь
Schools, Technical and Trade (ExceptTruck Driving)	Ь
Zoos and Botanical Gardens	SE
Accounting, Tax Preparation, Bookeeping, and Payroll Services	Ь
Advertising, Public Relations, and Related Agencies	Ь
Automatic Teller Machines	Ь
Automobile Parking (Commercial)	Ь
Banks, Finance, and Insurance Offices	Ь
Barber Shops, Beauty Salons, and Related Services	Ь
Bed and Breakfast Homes/Inns (Ord. 020-10HR; 5-4-10)	SR
Computer Systems Design and Related Services	Ь
Clothing Alterations/Repairs; Footwear Repairs	Ь
Construction, Building, General Contracting, without Outside	Ь
Storage	
Construction, Special Trades, without Outside Storage	Ь
Employment Services	Ь
Engineering, Architectural, and Related Services	Ь
Funeral Homes and Services	Ь
Kennels	SR
Laundry and Dry Cleaning Services, Non- Coin Operated	Ь

[Type text]

Legal Services (Law Offices, Etc.)	Ь
Management, Scientific, and Technical Consulting Services	Ь
Massage Therapists	۵
Medical/Health Care Offices	Д
Medical, Dental, or Related Laboratories	Ъ
Office Administrative and Support Services, Not Otherwise Listed	۵
Packaging and Labeling Services	Ь
Pet Care Services (Excluding Veterinary Offices and Kennels)	Ь
Photocopying and Duplicating Services	Ь
Photofinishing Laboratories	Ь
Photography Studios	Ь
Picture Framing Shops	Ь
Professional, Scientific, and Technical Services, Not Otherwise Listed	۵
Real Estate and Leasing Offices	Ь
Research and Development Services	SR
Travel Agencies (without Tour Buses or Other Vehicles)	Ь
Watch and Jewelry Repair Shops	Ь
Weight Reducing Centers	Ь
Antique Stores (See Also Used Merchandise Shops and Pawn Shops)	۵
Art Dealers	Ь
Bars and Other Drinking Places	SE
Book, Periodical, and Music Stores	Ь
Caterers, No On Site Consumption	Ь
Convenience Stores (with Gasoline Pumps)	Ь
Convenience Stores (without Gasoline Pumps)	Ь

Drugstores, Pharmacies, with Drive-Thru	Ь
Drugstores, Pharmacies, without Drive- Thru	Ь
Office Supplies and Stationery Stores	Ь
Optical Goods Stores	Ь
Restaurants, Cafeterias	d
Restaurants, Full Service (Dine-In Only)	d
Restaurants, Limited Service (Delivery, Carry Out)	Ь
Restaurants, Snack and Nonalcoholic Beverage Stores	d
Courier Services, Substations	Ь
Radio and Television Broadcasting Facilities (Except Towers)	d
Radio, Television, and Other Similar Transmitting Towers	SE
Utility Company Offices	d
Buildings, High Rise, 4 or 5 Stories	SR
Buildings, High Rise, 6 or More Stories	SE

STATE OF SOUTH CAROLINA COUNTY COUNCIL FOR RICHLAND COUNTY ORDINANCE NO. ___-13HR

AN ORDINANCE AMENDING THE RICHLAND COUNTY CODE OF ORDINANCES, CHAPTER 26, LAND DEVELOPMENT; ARTICLE X, SUBDIVISION REGULATIONS; SECTION 26-224, CERTAIN SUBDIVISIONS EXEMPT FROM ROAD STANDARDS; SO AS TO DELETE THE REQUIREMENT OF COUNTY REVIEW FEES.

Pursuant to the authority granted by the Constitution and the General Assembly of the State of South Carolina, BE IT ENACTED BY THE COUNTY COUNCIL FOR RICHLAND COUNTY:

<u>SECTION I.</u> The Richland County Code of Ordinances, Chapter 26, Land Development; Article X, Subdivision Regulations; Section 26-224, Certain Subdivisions Exempt From Road Standards; is hereby amended to read as follows:

Sec. 26-224. Certain subdivisions exempt from road standards.

The planning director, or his/her designee, may exempt subdivisions from the road construction requirements of Sec. 26-181 of this chapter only if the property is being transferred to the owners' immediate family members or is being transferred by will or intestate succession or forced division decreed by appropriate judicial authority. The subdivider must submit legal documentation satisfactory to the planning director, or his/her designee, in order to establish eligibility for this exemption. In addition, the subdivider must submit a "Hold Harmless Agreement" as to Richland County. This exemption shall apply only to initial division of property, not to subsequent sale or further subdivision by the heirs, devisees, or transferees. Plats of subdivisions so exempted shall show an ingress/egress easement providing access to all parcels, and shall contain the following information:

- (a) Names of owners of each parcel being created; and
- (b) Purpose of the subdivision; and
- (c) A note stating that "ROAD ACCESS NOT PROVIDED"; and
- (d) A note stating "THESE LOTS/PARCELS MAY NOT BE FURTHER SUBDIVIDED UNTIL ROAD ACCESS IS PROVIDED AND A REVISED PLAT IS APPROVED BY RICHLAND COUNTY".
- (e) Should the planning director, or his/her designee, exempt a proposed subdivision from the construction of the private roadway, the property shall also be exempt from delineation of jurisdictional and non-jurisdictional wetlands (for purposes of approving the plat for recordation

only; this section shall not supersede any state and/or federal requirement for construction in, around or through a jurisdictional wetland or flood zone). In the situation that a property owner requests exemption from road construction as outlined in this section, the property owner shall sign a statement that he/she understands that the proposed subdivision of land shall not be exempted from any other minimum standard set forth in this chapter, including any and all review fees, minimum lot size, etc.; provided, however, all Planning Department subdivision plan review fees shall be waived.

<u>SECTION II.</u> <u>Severability</u>. If any section, subsection, or clause of this ordinance shall be deemed to be unconstitutional or otherwise invalid, the validity of the remaining sections, subsections, and clauses shall not be affected thereby.

<u>SECTION III.</u> <u>Conflicting Ordinances Repealed</u>. All ordinances or parts of ordinances in conflict with the provisions of this ordinance are hereby repealed.

<u>SECTION IV.</u> <u>Effective Date</u>. This ordinance shall be effective retroactively from and after November 15, 2011.

RICHLAND COUNTY COUNCIL

	DV
Attest this the day of, 2013	BY: Kelvin E. Washington, Sr., Chair
Michelle M. Onley Clerk of Council	
RICHLAND COUNTY ATTORNEY'S OFFICE	
Approved As To LEGAL Form Only No Opinion Rendered As To Content	
First Reading: November 13, 2012	

December 18, 2012 (tentative) December 18, 2012 (tentative)

Public Hearing:

Second Reading: Third Reading:

RICHLAND COUNTY GOVERNMENT



Planning and Development Services Department

PLANNING DIRECTOR'S REPORT OF COUNCIL ACTIONS ZONING PUBLIC HEARING October 23, 2012 7:00 PM

Call to Order: Honorable Greg Pearce, Vice-Chair

Additions/Deletions to the Agenda: None.

Map Amendments:

Case # 12-30 MA, Oliver Gospel Mission/M. Kevin Garrison, RS-MD to OI (6.82 acres), TMS# 19904-03-02, 140 Flora Drive: A motion was made to defer this item to the November 27, 2012 Zoning Public Hearing meeting. The motion was approved unanimously. ACTION: PLANNING

Case # 12-32 MA, Terry Darragh/Richland County Landfill, Inc., RU to HI (79.11 acres), TMS# TMS#31600-02-18(p), Screaming Eagle Road: The public hearing was opened, and no one spoke. The public hearing was closed. Council unanimously gave first reading approval to the map amendment ordinance. ACTION: PLANNING, CLERK OF COUNCIL

Text Amendments:

An Ordinance amending Chapter 26, Land Development; Sec. 26-186, Green Code Standards; so as to repeal said the Green Code Standards effective 12-31-12: The public hearing was opened. Four people spoke in favor of the ordinance, while also encouraging work to be done on drafting a new "Green Code" ordinance. The public hearing was closed. Council unanimously gave first reading approval to the text amendment ordinance. ACTION: PLANNING, CLERK OF COUNCIL

An Ordinance amending Chapter 26, Land Development; Sec. 26-176, Landscaping Standards; Subsection (j), Protection of Existing Tress during Development; Paragraph (3), Exemptions – Tree Protection; so as to remove buffer and BMP requirements for forestry activities: The public hearing was opened, and no one spoke. The public hearing was closed. Council unanimously gave first reading approval to the text amendment ordinance. ACTION: PLANNING, CLERK OF COUNCIL

An Ordinance amending Chapter 26, Land Development; Sec. 26-53, Land Development Permits; so as to clarify the permitting process: A motion was made to defer this item to the November 27, 2012 Zoning Public Hearing meeting. The motion was approved. ACTION: PLANNING

An Ordinance amending Chapter 26, Land Development; Sec. 26-54, Subdivision Review and Approval; so as to clarify the subdivision review and approval process: A motion was made to defer this item to the November 27, 2012 Zoning Public Hearing meeting. The motion was approved. ACTION: PLANNING

Other Business: None.

Adjournment: Council adjourned at 7:16 p.m.

RICHLAND COUNTY GOVERNMENT



Planning and Development Services Department

PLANNING DIRECTOR'S REPORT OF DEVELOPMENT REVIEW TEAM (DRT) ACTIONS MAJOR SUBDIVISION AND MAJOR LAND DEVELOPMENT REVIEW October 25, 2012 1:00 PM

New Major Subdivisions:

Case # SD-06-06, Hunter's Run Phase 3, TMS# 23400-01-16, 39 lots, Langford Road: Sketch plan was approved by the Development Review Team.

Case # SD-12-05, Langford Road Tract, TMS# 17800-01-71, 101 lots, Langford Road: Sketch plan was approved by the Development Review Team.

New Major Land Development:

Case # SP-12-70, Cardinal Newman School, TMS# 19807-01-02; 19807-01-05; 19806-01-03; 120,452 square foot school, Alpine Road:

Site plans were approved with conditions that will be addressed prior to issuance of land development permit.